

2020-2021 Annual Plan Consultation River Management Activity Group HOKIO DRAINAGE SCHEME

Hokio Drainage Scheme



Scheme Facts

- Scheme Assets.
 - 4 floodgated culverts
 - 45 km of drainage channels
 - 1 weir
- Total Asset Value: \$444,926.
- Scheme Area 6,100ha.
- Majority of the catchment discharges directly in to Lake Horowhenua.
- Predominantly servicing dairy and horticultural land.



HOKIO DRAINAGE SCHEME

Strategic Direction

The focus of the Scheme over the next 3 years is to continue reduce the frequency of uncontrolled overland flows by improving the Scheme's drainage network.

Aim

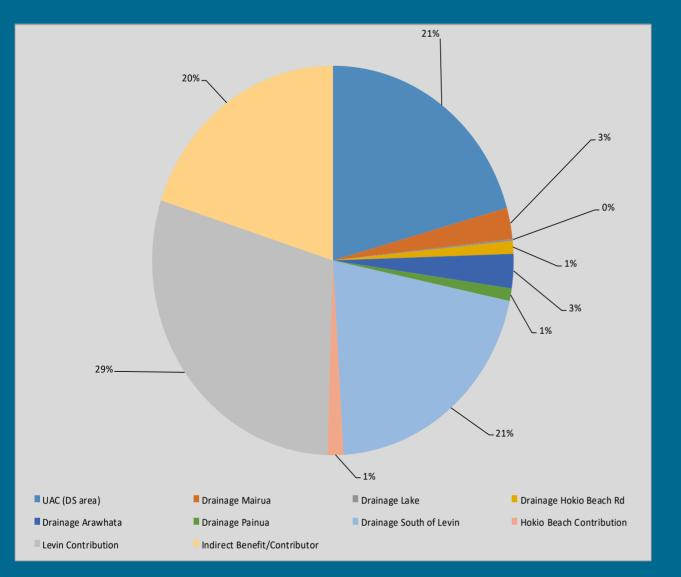
To reduce damage caused by uncontrolled overland flows to land and crops as well as reducing the sediment discharge into Lake Horowhenua.

Scheme Design Criteria

- Drainage Channels:
 - Design is based on a 2-5 year rainfall event.
 - Drain full drainage coefficient of 25mm/day.
- Culverts:
 - Designed based on drain full plus 30%.
 - Designed for a 50mm head loss over the culvert



Scheme Funding

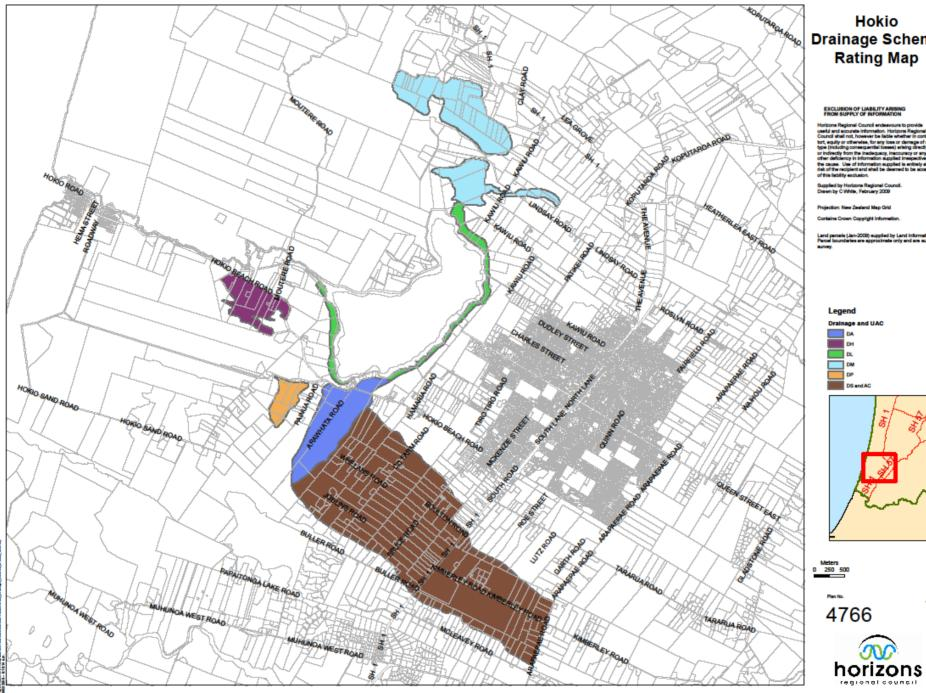


Funding Policy

The Schemes funding comes from three revenue sources:

- Targeted Rates differential targeted rates levied on properties directly benefiting from or causing the need for the work. 80% of scheme cost.
- General Rates uniformed rate levied over all properties in the Horizons Region. 20% of the scheme cost.
- Other income Revenue from lease land, forestry blocks, scheme reserves, etc. held by the scheme. This is used to reduce the level of the targeted rate





Hokio Drainage Scheme Rating Map

EXCLUSION OF LIABILITY ARISING FROM SUPPLY OF INFORMATION

Notizona Regional Council endersours to provide useful and sociaria information. Horizonal Regional Council relating, however be liable whether in contract, tori, equity or otherwise, for any loss or damage of any or holiced for the liablequark, inconcenty or any other decisions of information segulated the endity at the relation of the relationships, poind is endity at the relation of the relationships.

Supplied by Horizons Regional Council. Drawn by C White, February 2009

Projection: New Zealand Map Grid

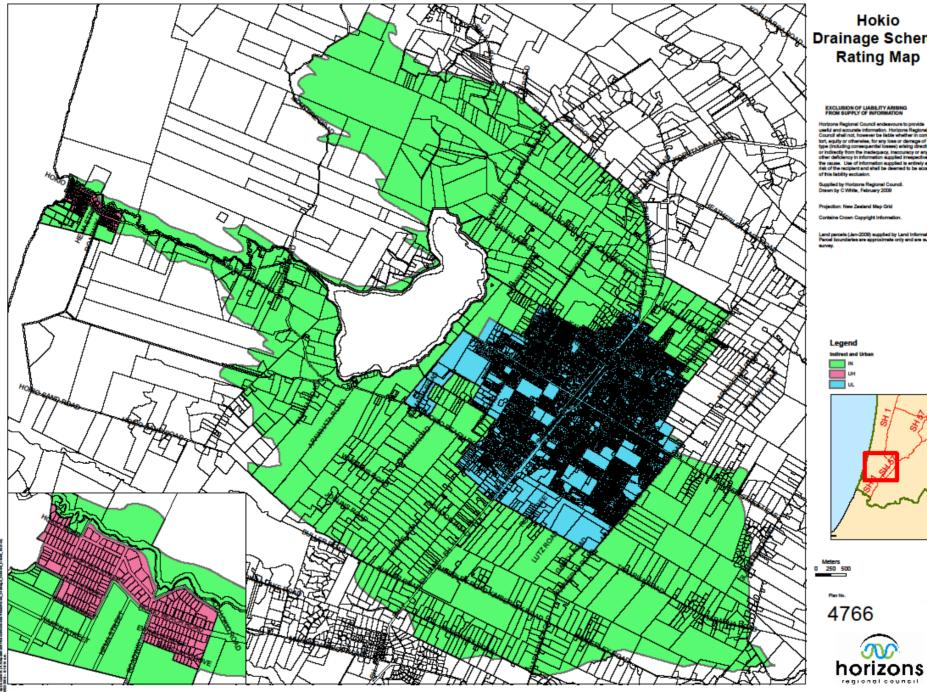
Contains Crown Copyright Information.

Land parcels (Jan-2009) supplied by Land Information NZ. Parcel boundaries are approximate only and are subject to



Plan No. 4766 S

regional council



Drainage Scheme Rating Map

Process sources for an uncertainty of the activity of the scoperation of the scoperation

Land parcels (Jan-2009) supplied by Land Information NZ. Parcel boundaries are approximate only and are subject to



Key Activities and Issues: 2019-20

- Scheme Expenditure
 - Expenditure is on track to come in within the approved budget.

• Works Activity

- Drain maintenance Continuing.
- Minor maintenance work being undertaken to sediment trap.

• Upgrades

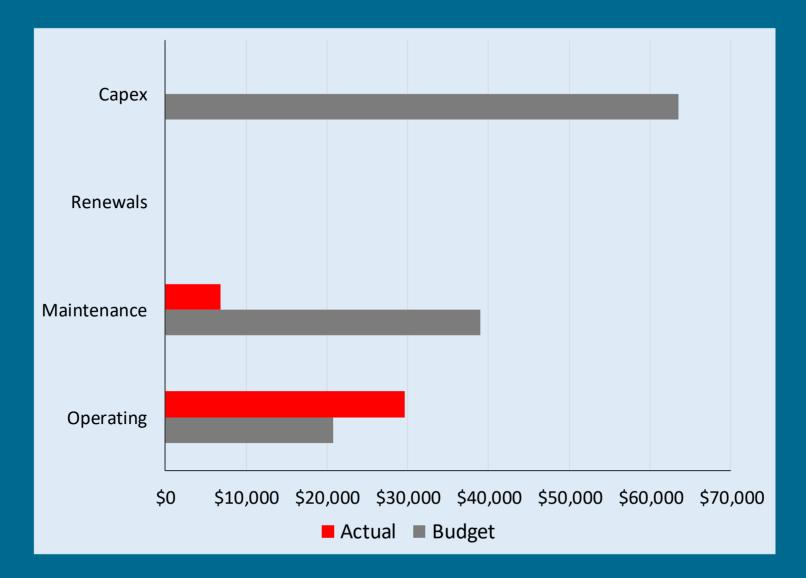
• While the initial upgrade program has finished there are still demands to improve drain conditions and re-alignments.

Investigations

• Tonkin and Taylor have been engaged to review the drainage network of the Arawhata and to look at option to improve the network and reduce the amount of sediment being carried through the network to the lake.

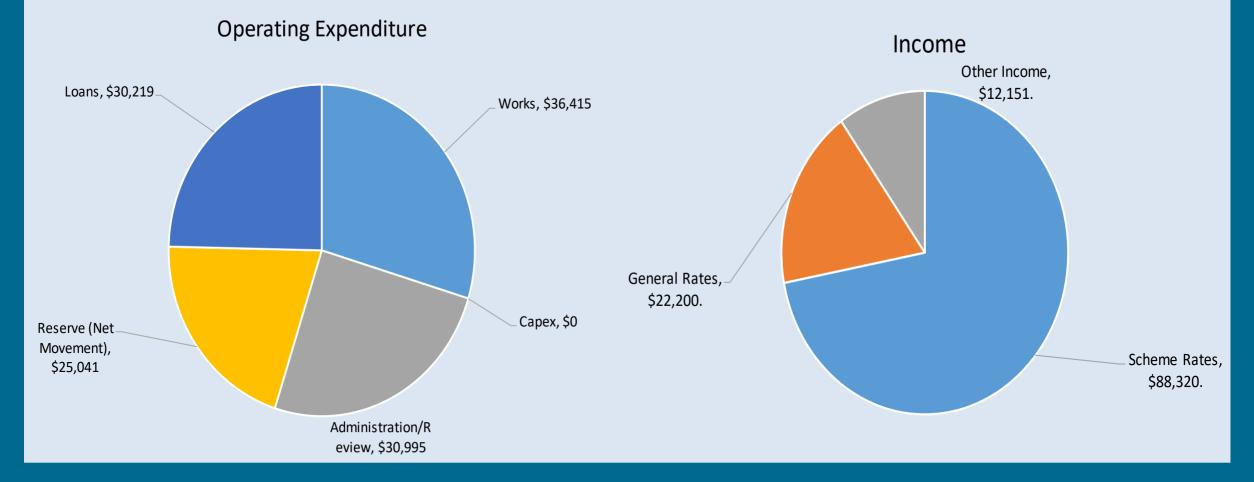


Works Budget vs Actual: 2019-20





Income and Expenditure: 2019-20



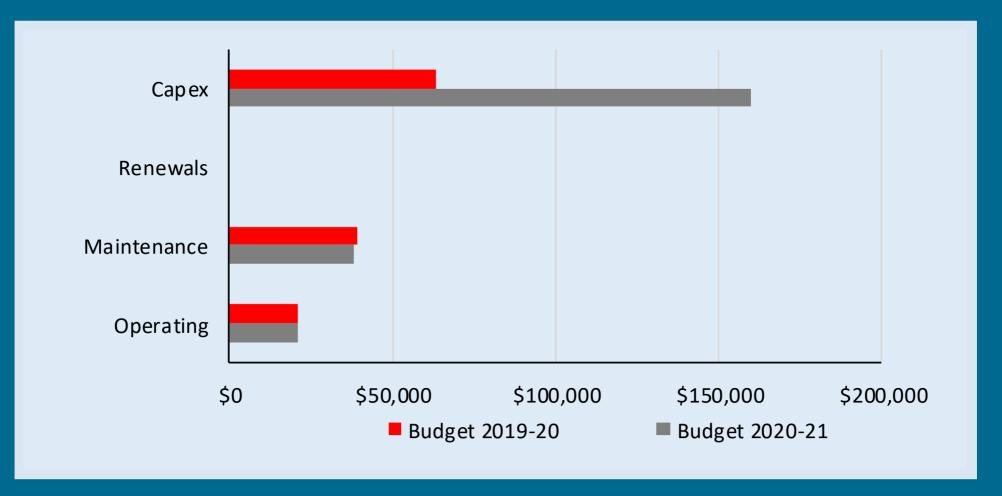


Key Activities and Issues: 2020-21

- Scheme Budget
 - Scheme Rate increase of 7%. (\$6,299)
 - \$160,000 loan drawdown for potential sediment control projects
- Works Activity
 - Increasing demand for drain maintenance.
 - On going demand for drainage improvements.
 - Sedimentation improvements within the Southern Drainage Network
- Scheme Review/Audit
 - A comprehensive review of the scheme classification is programmed for 2021-22.

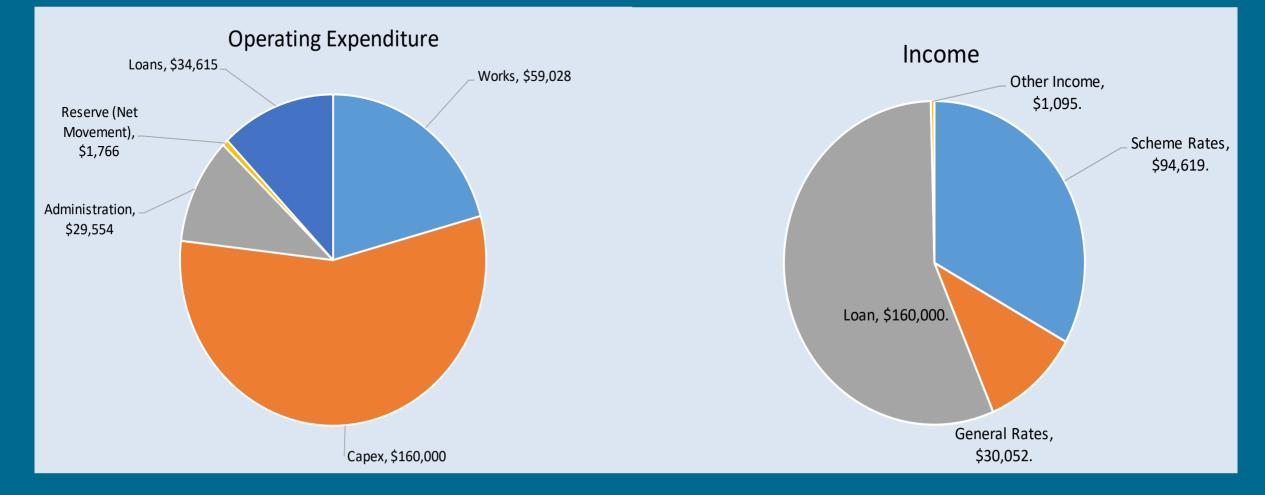


Works Budget 2019-20 vs 2020-21

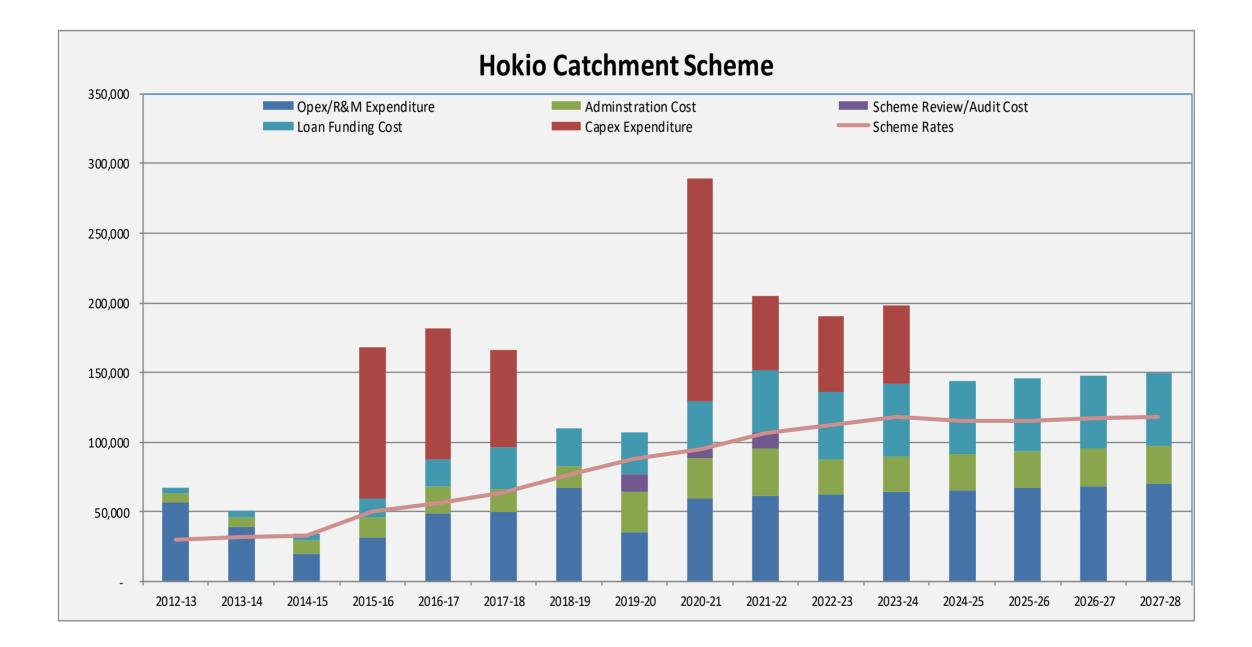




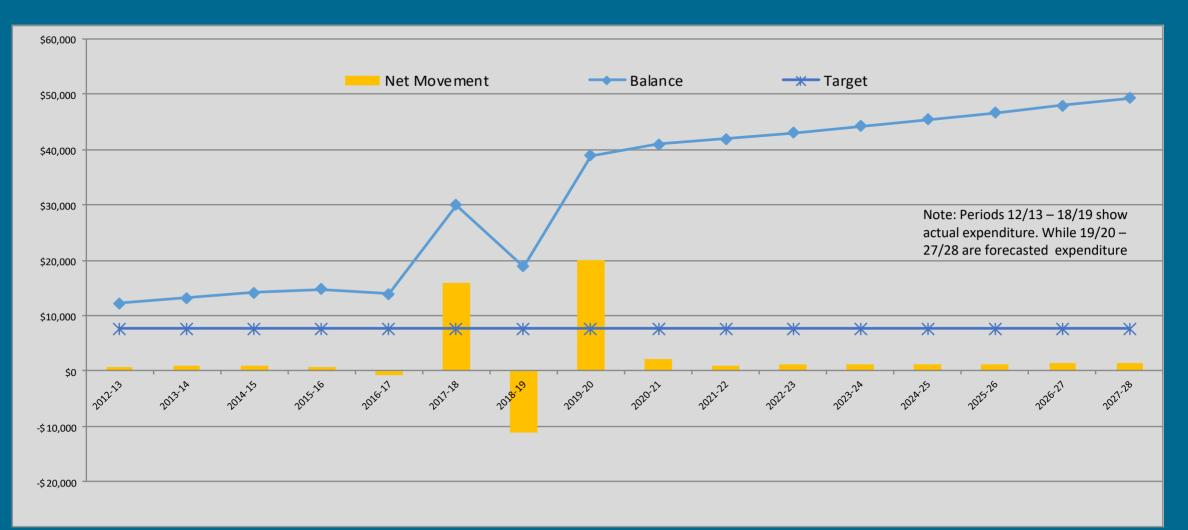
Income and Expenditure: 2019-20





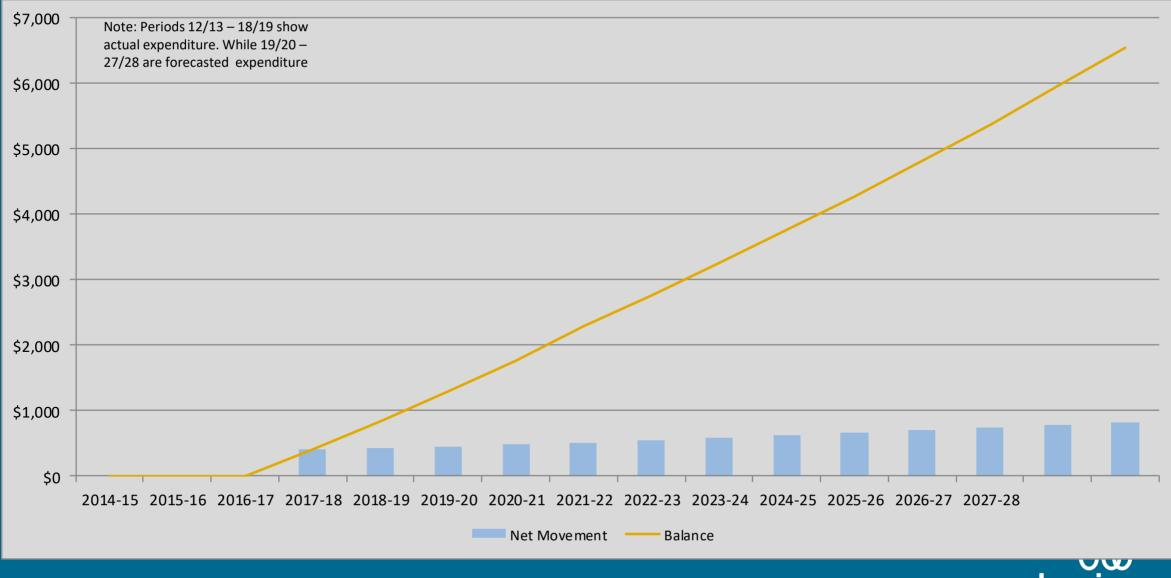


Emergency Reserve Balance



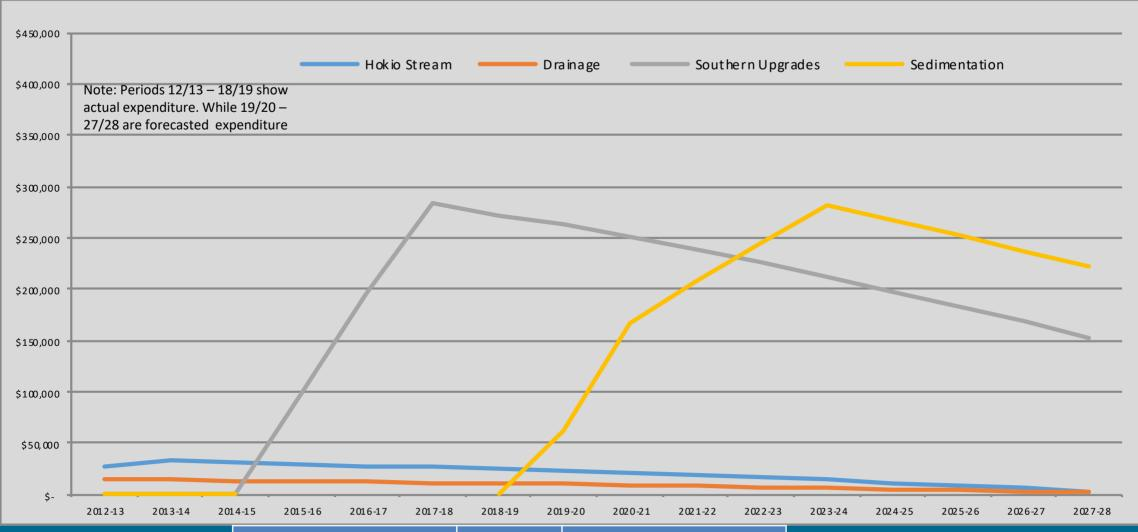


Renewal Reserve Balance





Loan Account Balances



Loan	Closing Balance 2019-20	Closing Balance 2020-21	
Hokio Stream	\$21,490	\$19,353	
Drainage	\$9,242	\$8,323	
Southern Upgrade	\$254,009	\$240,945	
Sedimentation	\$0	\$151,693	



lssues	Action Required	Who	Comment
Distribution of presentations	The slides and black and white copies of the presentation unclear can we send a copy of the presentation to all those that have attended	John	Done
Lake Horowhenua	Horizons hold a meeting with all of the affected parties to discuss all of the issues affecting the lake	Ramon	
Environmental	What are the present environmental outcomes achieved from the improvements undertaken by the scheme	Natural Resources & Partnership	
Hokio Stream mouth	Wetland that was bulldozed in down at the mouth of the Hokio Scheme nothing has been done to repair the damage and Horizons is failing to arrange meeting to fix the issue	Natural Resources & Partnership	
Market gardens	HRC should be actively monitoring all of the market gardens to ensure that they all comply with the 5m between cultivated land and any water course.	Compliance	
Further information required	Vivienne Taueki and Christine Moriarty would like detailed environmental reports of the quality of the water being discharged into Lake Horowhenua	Natural Resources & Partnership	



The End

